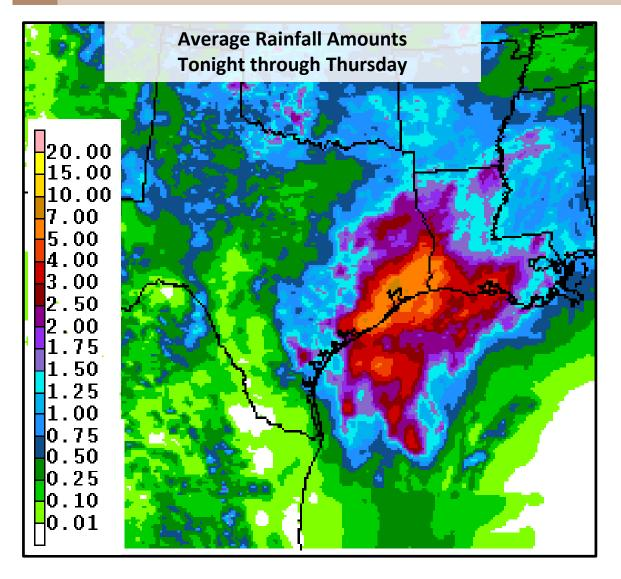
## **Unsettled Weather through Thursday**

## Tonight through Thursday





#### What?

☐ Good chances of rain and embedded thunderstorms as deep tropical moisture moves into the region. Precipitation heavy at times.

#### When?

☐ Tonight through Thursday afternoon.

### **Average** forecast rainfall totals? (spread out between now and Thurs):

- ☐ Areas generally southeast of the Highway 69/59 corridor: 3-5 inches...with localized much higher amounts possible.
- ☐ Areas generally northwest of the Highway 69/59 corridor: 1-3 inches...with localized higher amounts possible.

### Hazards?


- ☐ Flash flooding.
  - Potential for several inches of rain to fall in a short time period. This would increase the flash flood threat.
- ☐ Coastal flooding from high tides. See next slide.
- ☐ Elevated winds, seas and high risk of rip currents. See next slide.

6/4/2019 4:00 PM www.weather.gov/houston

# **Unsettled Weather through Thursday**

## Tonight through Thursday



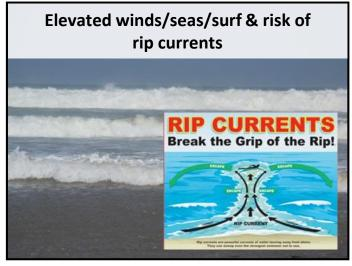


- ☐ Streamflow conditions across SE TX are near normal to slightly above normal.
- ☐ Minor river flooding likely with Moderate river flooding possible in areas with 3-6+ inches. Lower threshold for smaller basins. Higher threshold for larger basins.
- Rivers of concern include Lavaca, Navidad, Tres Palacios, San Bernard, Brazos, Navasota, San Jacinto, and Trinity.
- ☐ Harris County Bayous will be driven more by rainfall rates.

  Anything over 2" per hour will cause issues.



- Water/tide levels becoming 1.0-1.5 feet above normal.
- Minor coastal flooding possible around times of high tide late tonight through Thursday along Gulf facing shorelines...generally east of Freeport.
- ☐ Susceptible locations include Highway 87@124 on the Bolivar Peninsula, Blue Water Highway and Surfside.
- ☐ High tide times:
  - ☐ Galveston North Jetty: Wed 736am, Thur 834am
  - ☐ Freeport: Wed 733am, Thur 827am



- ☐ Increasing onshore winds and building seas can be expected.
- Small Craft Advisories are in effect.
- Building surf along area beaches along with a risk of strong rip currents.
- ☐ Swim near a lifeguard if going to the beach.
- Do not swim next to rocks, jetties, or piers. Do not swim or wade at San Luis Pass. Tidal currents and rip currents will be much stronger at those locations.

6/4/2019 4:00 PM www.weather.gov/houston